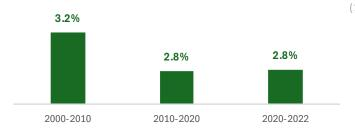
Tajikistan

Green Roads Profile

General

Road length (2022) 42,222 kilometers

Average annual growth rate of road length



Tajikistan's road network is comprised of 8.8% motorways, highways, and primary roads and 91.2% secondary roads, local roads, and other roads

Subregion **Central and West Asia**

Population (2024) 10.3 million

Urban population 29%

Gross domestic product (GDP PPP, 2022)

48.64 billion USD

Income class

Low and lower middle income

Land area

139 thousand sqkm (2,3)

Rural population

71% (2)

GDP per capita (PPP, 2022)

4,887 USD

(2,3)(3)

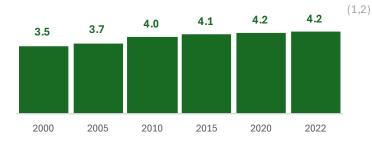
(1,3)

(1.3)

Road infrastructure availability (2022)

4.2 kilometers per thousand population

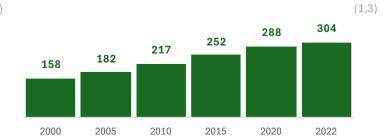
Road infrastructure availability trend, kilometers per thousand population



Road infrastructure density (2022)

(1,2) **304** meters per square kilometer

Road infrastructure density trend, meters per thousand population



Road infrastructure availability in Asia-Pacific, kilometers per thousand population

(1,2)0 50 10 20 30 40 ■ Asia-Pacific Average Tajikistan, 2022

ROAD FEDERATION

Road infrastructure density in Asia-Pacific, meters per square kilometer

5,000 10,000 15,000 ■ Asia-Pacific average Tajikistan, 2022 Developed with the support of:





Road vehicles (2023) **n.d.**

Share of vehicles by type

Public-private partnership investments in road sector,

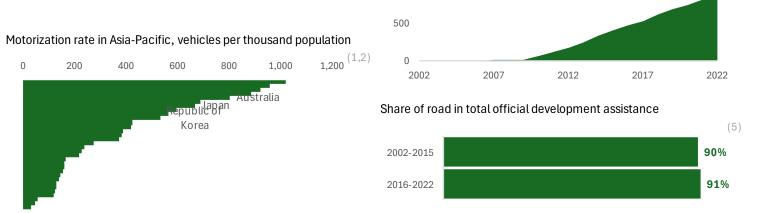
(1) cumulative million USD

Share of road in total public-private partnership investments

(5)

Motorization rate (2023) **n.d.**

(1,2) Official development assistance in road sector, cumulative million USD



1,000

Road vehicles include 2- and 3-wheelers, LDVs, buses and other informal public transport, trucks, and other unclassified types

Road quality (perception) vs. governance effectiveness score (2009-2019) 100 Australia Singapore New Zealand Japan 90 Hong Kong, China Governance effectiveness score Republic of Korea 80 People's Republic of China Malaysia Brunei Darussalam Georgia 70 **Philippines** Armenia - Thailand 60 India 50 Viet Nam Indonesia 40 Kazakhstan Azerbaijan Russian Federation 30 Bangladesh Kyrgyz Republic 20 Pakistan Nepal -10 Cambodia Tajikistan 0 2 1 3 4 5 6 Road quality (perception) 1 = Extremely poor road quality 7 = Extremely good road quality









Quality of Life and Fostering Inclusive Growth

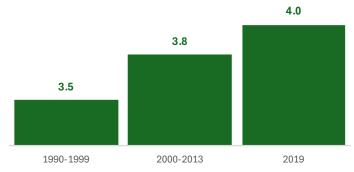
Rural access index (2023)

61%

Rural population without access to all-season roads (2023)

2.76 million

National street network disconnectedness index

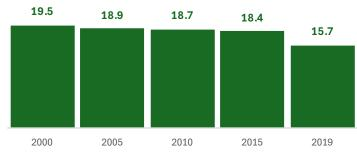


This indicator is a summary scalar measure for street-network sprawl describing connectivity of local street networks across the world

Road crash fatalities (2019)

1.5 thousand deaths

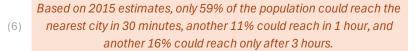
Road crash fatality rate per 100 thousand population



Asia-Pacific average is 15.7 fatalities per 100 thousand population

Mean speed (2022)

68 kilometers per hour



(2,6) Logistics performance index score (2023)

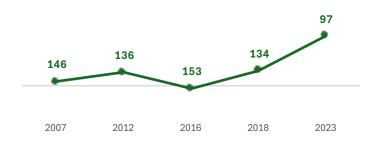
2.5/5 (10)

| Infrastructure score

(7) **2.5/5** (10)

Logistics performance index ranking trend

(10)



Percent of firms choosing transportation as their biggest obstacle -

(2,8) Manufacturing (2019)

(8)

(9)

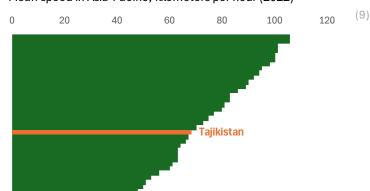
1.7% (11)

Percent of respondents answering high/very high - Level of Fees and Charges on Road transport (2014)

100.0% (11)

Level of fees and charges for less than full truck loads are considered

Mean speed in Asia-Pacific, kilometers per hour (2022)



Developed with the support of:





AIIB



(13)

(14)

Employment in transport sector (2022)

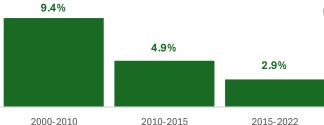
139 thousand employees

Share of transport sector in total employment (2022)

(12)5.7% (12)

Share of females in total transport sector employment (2022)

(12) **8.0%** (12)



Average annual growth rate of transport sector employment

Decarbonization

Road transport energy consumption trend

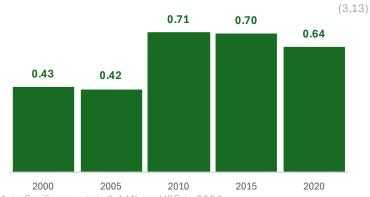
Assuming 2000 value as base (100)

900 800 700 600 500 400 300 200 100 2000 2005 2010 2015 2020

Between 2000-2010, Tajikistan's road transport energy consumption grew 16.0% annually. Between 2010-2020, road transport energy

100% of Tajikistan's transport energy consumption is in the road sector.

Road transport energy intensity with GDP, TJ per USD (PPP)



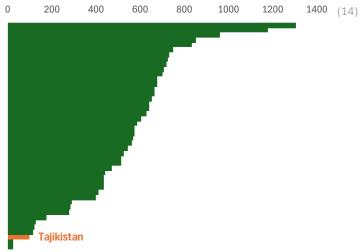
consumption grew 6.5% annually. Asia-Pacific average is 0.4 MJ per USD in 2020

Grid emission factor (2022) 99.3 gCO2 per kWh

Grid emission factor trend, gCO2 per kWh



Grid emission factors in Asia-Pacific, gCO2 per kWh





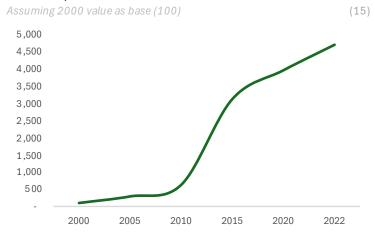




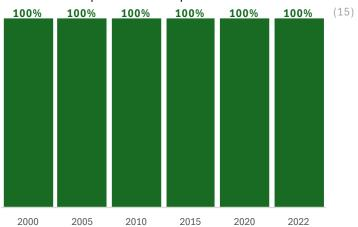


(16)

Road transport CO2 emissions trend



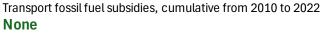
Share of road transport in total transport CO2 emissions



Between 2010-2019, Tajikistan's road transport fossil CO2 emissions was growing 19.7% annually. After the COVID-19 pandemic, road transport CO2 emissions was growing 9.0% annually.

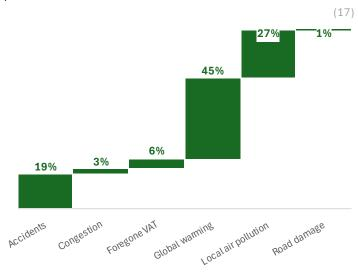
Road transport CO2 emissions intensity with GDP trend

(3,15)

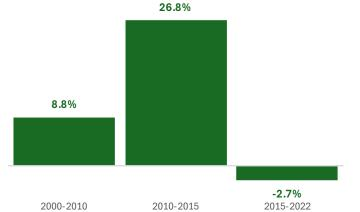


0.0% of Asia-Pacific total

Implicit fossil fuel subsidies due to externalities



Data includes all sectors and all fuel types











Climate Resilience and Disaster Preparedness

Expected annual damages to road and rail infrastructure due to hazards (2019)

21.95 million USD

Share of road in total transport infrastructure in multihazard average annual loss to transport infrastructure (2023) **90.8**%

National road vulnerability index ranking (2023)

203rd out of 208 countries

(20)

Share of population in low elevated coastal zones (2018) **0.0**%

(21)

(19)

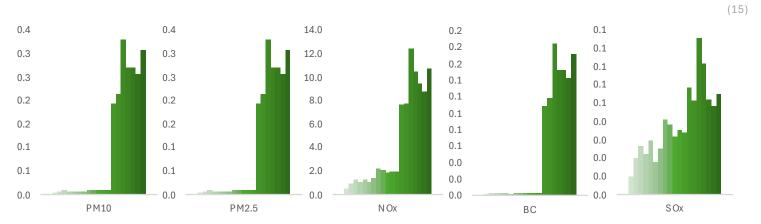
(18)

Pollution, Water and Land Management, Preserving Biodiversity, and Sustainable Materials

Paved roads (2023)

n.d. (1)

Road transport air pollutant emissions, thousand tonnes (2000-2018)



In 2022, road transport contributed 66.1%, re-suspended dust contributed 33.9% in transport PM10 emissions. In total, road transport contributed about 3.4% in total PM10 emissions in Tajikistan.

Deaths due to occupational exposure to diesel engine exhaust

|2000-2010 |2011-2018 **48 deaths 54 deaths**

Share of biofuels in road transport energy consumption (2020) **n.d.**

Domestic consumption per capita, tonnes (2024)

|Tajikistan | Asia-Pacific **4.5 tonnes** | **13.8 tonnes**

Domestic consumption is the total amount of materials directly used in the economy (used domestic extraction plus imports), minus the materials that are exported.

Terrestrial and marine protected areas (2022)

22.3% (3)

(22) (% of total territorial area)

Terrestrial protected areas Marin 22.3% n.d.

(13) (% of total land area)

Marine protected areas

(% of territorial waters)

Forest area (2021)

3.1%

(23) (% of land area)









Tajikistan Green Roads Profile

Policy Measures

Policy document	Year	Road-related measures
National Transport Development Program of the Republic of Tajikistan up to 2025	2011	General infrastructure improvements, Technologies on transport asset management, General transport asset management, Investment volume for transport, Road infrastructure expansion
ORDER OF THE GOVERNMENT OF THE REPUBLIC OF TAJIKISTAN of April 1, 2011 No. 165 About approval of the State target development program of transport complex of the Republic of Tajikistan till 2025	2011	Technologies on transport asset management, General transport asset management, Investment volume for transport, Reference to finance mechanisms within country
Safely Connected: A Regional Road Safety Strategy for CAREC Countries, 2017–2030	2017	General infrastructure improvements, Vehicle inspection and maintenance, Technical standards for road infrastructure, Request for financial support to develop transport, National road safety strategy, Passenger and freight load limits, Audits/ star rating for existing roads for road safety, Audits/ star rating required for new road infrastructure for road safety
Updated Nationally Determined Contribution	2021	Climate-resilient design standards, Technical standards for road infrastructure, Transport infrastructure resilience, General transport asset management, Measures to improve rural-urban connectivity, Road infrastructure expansion
National Development Strategy of the Republic of Tajikistan up to 2030	2016	General infrastructure improvements
International Energy Charter	2015	General infrastructure improvements
Medium terms development program of the Republic of Tajikistan	2016	General infrastructure improvements, Technologies on transport asset management, General transport asset management, Investment required for specific projects, Road infrastructure expansion
First Nationally Determined Contribution	2015	Transport infrastructure resilience

Notes



(*) Policy measures and targets were extracted from policy documents as listed in the ATO National Transport Policies Database

https://bit.ly/ATOpolicyrepository

References

(1) Country Official Statistics

(2) UN Population Database (2022), https://population.un.org/wpp/

(3) World Bank (2022), https://data.worldbank.org/

(4) PPI Database (World Bank, 2023), https://ppi.worldbank.org/en/ppi

 $(5) Organisation for Economic \, Co-operation \, and \, Development \, (OECD) \, (2022),$

https://stats.oecd.org/Index.aspx?DataSetCode=CRS1#

(6) Socioeconomic Data and Applications Center (CIESIN, 2023),

https://sedac.ciesin.columbia.edu/data/set/sdgi-9-1-1-rai-2023

(7) Millard-Ball, et al (2019), https://sprawlmap.org/#globe

(8) Global Health Observatory (WHO, 2019),

https://www.who.int/data/gho/data/themes/topics/topic-details/GHO/road-traffic-mortality

(9) Moszoro & Soto (IMF, 2022),

 $\label{lem:https://www.imf.org/en/Publications/WP/Issues/2022/05/20/Road-Quality-and-Mean-Speed-Score-518200$

(10) Global Competitiveness Report (WEF, 2019),

https://www3.weforum.org/docs/WEF_TheGlobalCompetitivenessReport2019.pdf

(11) Enterprise Surveys (WB, 2019),

https://datacatalog.worldbank.org/dataset/enterprise-surveys

(12) International Labor Organization (ILO, 2023), https://ilostat.ilo.org/data/bulk/

(13) UN Energy Statistics (2021),

https://unstats.un.org/unsd/energystats/dataPortal/

(14) Ember (2023),

https://ember-climate.org/data-catalogue/yearly-electricity-data/

(15) Emissions Database for Global Atmospheric Research (EC, 2023),

https://edgar.jrc.ec.europa.eu/

(16) Fossil Fuels Consumption Subsidies 2022 (IEA, 2022),

https://www.iea.org/reports/fossil-fuels-consumption-subsidies-2022

(17) Climate Change Dashboard (IMF, 2024),

https://climatedata.imf.org/pages/access-data

(18) Koks, et al. (2019), https://www.nature.com/articles/s41467-019-10442-3

(19) Coalition for Disaster Resilient Infrastructure (CDRI, 2023),

https://giri.unepgrid.ch/facts-figures/building-infrastructures

(20) Koks, et al. (2023).

https://iopscience.iop.org/article/10.1088/2634-4505/acd1aa

(21) Environmental Vulnerability Indicators (UN, 2018).

https://www.un.org/development/desa/dpad/least-developed-country-category/evi-indicators-ldc.html

(22) Global Health Data Exchange (GBD, 2019),

https://vizhub.healthdata.org/gbd-results/

(23) Global Materials Flow Database (UNEP, 2023),

https://www.resourcepanel.org/global-material-flows-database

Disclaimer

This profile was developed by Asian Transport Outlook in support of TA-6756 Improving Infrastructure Sustainability Through Better Asset Management – Developing a Green Roads Toolkit and Guidance for ADB Projects. The ATO is an initiative developed under TA-6763 REG: Accelerating Innovation in Transport - Asian Transport Outlook: Phase 3 (55119-001) of the Asian Development Bank (ADB) and is also being supported by the Asian Infrastructure Investment Bank (AIIB) through Purchase Order No. CW39446 AIIB Support: Asian Transport Outlook Phase 3.

The ATO project collects, collates, and organizes data from publicly available official, as well as reputable and peer-reviewed secondary sources, which may contain incomplete or inconsistent data. It is important to note that the ATO does not generate data. Moreover, while the ATO carries out quality control and assurance of whether the data are truthfully reflected in the ATO, the ATO does not make any warranties or representations as to the appropriateness, quality, accuracy, or completeness of the data in the ATO databases, and in the knowledge products that are produced from such.

Users are encouraged to scrutinize, verify, interpret, and judge the data before utilizing them.







